RP763 v2

REPUBLIC OF RWANDA Ministry of Infrastructure

ENERGY WATER AND SANITATION AUTHORITY (EWSA)



Electricity Access Rollout Programme (EARP)

Head Office: Avenue de l' Ihema, P.O.Box 537, Kigali-Rwanda Tel: (250) 598202 or 573666 E-mail: <u>ewsa@rwanda1.com</u> Website: <u>www.ewsa.rw</u>

ABBREVIATED RESETTLEMENT ACTION PLAN FOR CONSTRUCTION OF MV LINES IN RULINDO AND RUHANGO DISTRICTS

October 2012

ACRONYMS

ARAP:	Abbreviated Resettlement Action Plan
EARP:	Electricity Access Rollout Program
PAPs:	Project Affected Persons
RoW	Right of Way
RPF:	Resettlement Policy Framework
rwf:	Rwandan Francs

ABBREVIATED RESETTLEMENT ACTION PLAN FOR CONSTRUCTION OF MV LINES IN RULINDO AND RUHANGO DISTRICTS PAGE 2

SUMMARY OF CONTENTS

Section Number

EXECUTIVE SUMMARY

- 1 DESCRIPTION OF THE PROJECT
- 2 POTENTIAL IMPACTS AND AFFECTED POPULATION
- **3** FINDINGS OF THE CENSUS
- 4 DESCRIPTION OF COMPENSATION AND OTHER RESETTLEMENT
- 5 ELIGIBILITY
- **6** VALUATION OF AND COMPENSATION FOR LOSSES
- 7 CONSULTATION WITH PAPS ON ALTERNATIVES ACCEPTANCE
- 8 GRIEVANCE REDRESS MECHANISM
- 9 DESCRIPTION OF ORGANISATIONAL RESPONSIBILITIES
- **10** IMPLEMENTATION SCHEDULE
- 11 FRAMEWORK FOR MONITORING, EVALUATION AND REPORTING

EXECUTIVE SUMMARY

The Electricity Access Rollout Program with the support of the World Bank has identified for construction of MV lines in Ruhango and Rulindo districts in the southern and Northern Province Respectively. The construction of Kinazi- Rutabo MV line is 8 km while Bulima – Matara is 4.5 km all in Ruhango district and Masoro-Rusine is 5.6 Km in Rulindo district.

The construction of the MV lines implies a need for the destruction of crops and trees, thus leads to the poor production of yields from the affected people or PAPs. This therefore principally triggers World Bank Operational Policy OP4.12 on involuntary resettlement and Rwanda laws on expropriation and land ownership. In accordance with the World Bank Policy OP 4.12 a resettlement action/compensation plan must be developed to be submitted to World Bank for approval.

This is therefore the duly prepared Abbreviated Resettlement Action Plan (ARAP) by the project in line with all the necessary requirements outlined in the Resettlement Policy Framework (RPF) document. The main elements of the ARAP are: public consultation, documentation and valuation of assets, disclosure of entitlement, preparing of alternatives, compensation and resettlement, addressing grievances, monitoring and reporting.

This report principally describes the activities of the project that is proposed and the associated impact arising there from. The section on valuation on destroyed properties/assets highlights the existing crops and trees in the right of way (RoW), brief biography of the Project Affected Persons (PAPs) and the magnitude of the loss. The report also describes the process used in the valuation of existing crops and Trees in the project sites.

The census was done by a team from the PAPs, the village and cell representatives and respective sector officials as well as EARP team¹ indicating who will lose crops, including trees and the valuation of the destroyed properties. The main objective of this Abbreviated

¹ ESS Team

Resettlement Action Plan is to ensure just compensation of the PAPs for the loss of crops and trees in the project sites that were destroyed or cleared in the process from surveying to the end of line construction activities.

The persons to be compensated were meaningfully consulted and participated in planning and implementing the compensation process.

Before and during the creation of this documentation, meetings were held on site to inform the PAPs that their properties might at some point be destroyed or cleared to make way for the construction of MV lines. In the meetings, PAPs got to know how the compensations will be done and their major role in the Project activities.

The PAPs, EARP, Cells, the Sectors and districts participated in the surveys, reviews and the signing of all documentation related to the compensation process. EARP/EWSA will provide compensation for crops through the District and ensure all PAPs receive their cash through their Personal Bank accounts. The EARP, Districts and Sectors will ensure that the eligible PAPs are compensated. EARP together with the District will be responsible for monitoring and reporting the implementation of the ARAP.

Any aggrieved party may ask for justification of the decisions from the Resettlement and Compensation Committee, but should the answer still be unsatisfactory, they may appeal to the local leadership starting with the Cell, Sector and District leaders. If the grievances are not resolved in this way, local courts should be used. If the case is not resolved it will proceed to the Land Commission and then to the Courts of Law. EARP will ensure that all PAPs understand the complaints procedure and will ensure each party involved fulfils its duties to the PAPs ensuring just compensation.

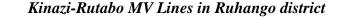
1. DESCRIPTION OF THE SUB PROJECTS

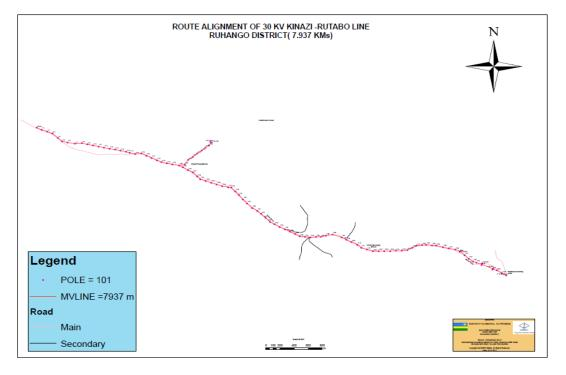
These involved the construction of Kinazi- Rutabo MV lines of 8 km and Bulima –Matara of 4.5km all in Ruhango district in the southern province of Rwanda while Masoro-Rusine MV line of 5.6Km in Rulindo district, northern province of Rwanda. Much of all crops and trees destroyed are owned by individuals and few are owned by the government. The construction of these MV lines will enable people to be connected to the national grid and be able to transform their socio-economic wellbeing.

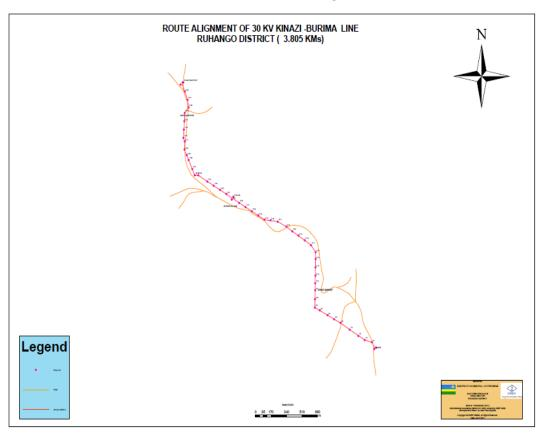
The planned activities consisted of:

- Preparation of ARAP document and compensation
- Site Preparation/clearing of trees and crops
- The entire construction of the MV lines
- Erection of poles

The construction activities were done by EARP construction team that worked with the existing PAPs so that they are equitably compensated and the construction process to be completed smoothly.

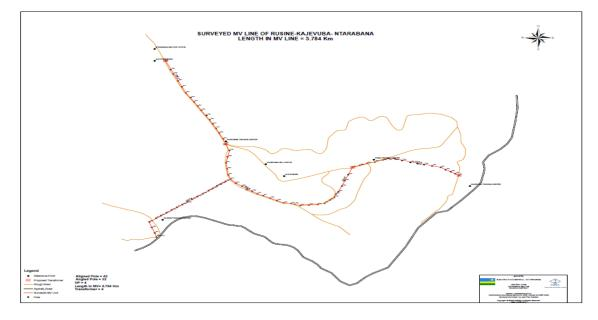






Kinazi-Burima line route in Ruhango district

Rusine-Masoro line route in Rulindo district in the Northern Province



2. POTENTIAL IMPACTS AND AFFECTED POPULATION

The construction of Kinazi- Rutabo MV line of 8 km and Bulima –Matara of 4.5km all in Ruhango district in the southern province of Rwanda while Masoro-Rusine MV line of 5.6Km in Rulindo district, Northern Province of Rwanda had necessary associated permanent and temporary loss of existed crops and trees. Note that land under the distribution lines will continue to be used by the owners by cultivating crops except trees which can reach more than two meters of height, that's why EARP subcomponents do not require land acquisition in its sub projects.

2.1. Loss of land and crops.

The civil works construction of MV lines entailed clearing the vegetation inherent in the project site which includes fruit trees, other trees, elephant grass and crops that have been planted or cultivated by the PAPs and no land acquisition took place.

3. FINDINGS OF THE CENSUS

Topographic works were done by the EARP GIS/surveyors team to confirm the project line route. Meetings were held before the census begun to explain to the PAPs the project activities and the importance of the ARAP preparation. In those meetings the Compensation Committees in these districts were formed. These Committees were composed of the representatives of Rulindo and Ruhango Districts, local leaders, representatives of the PAPs and the EARP team.

3.1. Documentation of holdings and assets

The Compensation Committees in the districts of Rulindo and Ruhango carried out a detailed inventory of the trees and crops that will be compensated. PAPs were available so that the Socio-Economic information is filled.

3.2. Vulnerable groups or persons

The socio-economic survey indicated no disabled people amongst those losing crops and trees. If any others are identified in the course of the implementation of the ARAP, special attention will be given to their needs and reported in the Progress Reports to this ARAP.

3.4. Record keeping

The full information in this ARAP will be evaluated by the Sector leaders and PAPs. EARP, Sectors and the Districts will keep this information including the relevant records and copies.

3.5 Determination of cut-off date

The entitlement cut-off date refers to the time when the assessment of persons and their property in the identified project starts and therefore new cases of affected people will not be considered. The cutoff date was determined through a meeting with the PAPs and the representatives of Ruhango and Rulindo Districts and EARP before the census survey was carried out.

4. DESCRIPTION OF COMPENSATION AND ASSISTANCE

4.1. Accessibility of jobs to PAPs during marshland rehabilitation

During the construction works, EARP and the Districts of Ruhango and Rulindo ensured that the PAPs got first priority during job allocation at the site. This facilitated additional income that helped and supported these people, activities included the carrying of poles to the sites and the clearing of bushes.

5. ELIGIBILITY

Eligibility for compensation is enshrined under the Rwandan Constitution (Article 29), the Expropriation Law of Rwanda (No 18/2007 of 19/04/2007) and OP 4.12 of the World Bank. These documents regulate and give entitlement to those affected, whether or not they have written customary or formal tenure rights.

In the Rwandan Expropriation Law the person to be expropriated is clearly defined under article 2 (7) to mean "any person or a legally accepted association operating in the country who is to have his or her private property transferred due to public interest as well as legally accepted local administrative entities local administrative entities".

6. VALUATION OF AND COMPENSATION FOR LOSSES OF CROPS AND TREES

This section describes the methodologies that were used to value losses and determine replacement costs as well as the roles of the different institutions and PAPs during the determination of compensation process.

6.1. Magnitude of expected loss

The magnitude and impact of the expected loss will be termed average because of the number of people that lost their crops and trees.

6.2. Compensation for crops

A census of everyone losing crops due to the construction process that was undertaken. All the crops and trees were valuated by the Compensation Committees in the district of Rulindo and Ruhango. The valuations of those crops and trees were used according to the current rates in Rwanda expropriation law. The value of crops depends on its type and age.

Compensation impact on crops and trees.

Article	District	Number of households/PAPs	Cost (rwf)
Crops and Trees	Rulindo	124	30,411,331
	Ruhango	110	7,336,425
	TOTAL	234	37,747,756

7. CONSULTATION WITH PAPs ON ALTERNATIVES ACCEPTANCE

Consultation meetings with PAPs began in September 2011 to discuss issues related to compensation. EARP held these meetings with the local communities at the site for Ruhango and Rulindo districts in order to inform them about the planned subprojects.

The local communities were fully involved in all the processes of the development of this ARAP and are well informed about the construction of the MV lines.

Upon identification of the households that were affected by the project, EARP staff organized meetings with the Districts of Rulindo and Ruhango to discuss compensation requirements and concerns. The Districts arranged meetings for the negotiations with the local communities to discuss the alternatives for compensation.

7.1. Verification and Disclosure of entitlements

Public consultations took place from the initial stage of ARAP preparation with the local community and PAPs involved in the process of documentation and valuation of their assets.

7.2. Main issues raised by the PAPs during the first meeting we had.

The issues raised at the consultation meetings are summarized in Table below, along with the responses given by the committee.

Issues	Responses
Valuing affected	The valuation of the crops and trees will be done with reference
assets (crops and	to current compensation rates applied in Rwanda.
trees)	
How will I receive	All payment will be made directly to PAP personal bank
my money?	account or SACCO.
Employment	The PAPs will be given priority in recruiting during
	construction works as Man powers.

Issues of PAPs and responses given

7.3. Agreement on compensation and preparation of contracts

It is proposed that an agreement between the Districts of Rulindo and Ruhango and EARP for compensation and for payments to the PAPs to take place.

8. GRIEVANCE REDRESS MECHANISM

The first step of redresses is to inform those to be compensated of their rights during the valuation and compensation process. In the event that the PAP rejects the value given by the Compensation Committee, he or she can ask for justification of the figure from the Committee. Should they still disagree with the value given, they can appeal to their local leadership starting at the Cell level, then the Sector and finally the District leadership. The District Land Commission officer should be present at many of the local meetings and understands the ARAP process; local leaders will be encouraged to consult when addressing appeals. Here the National expropriation and compensation law is to be consulted by both sides.

If the grievance is not resolved via the local leadership structure, and the Land Commission upholds the original value, the complainant's final resort shall be to file the case to the competent Court of Law. According to Article 26 of the Expropriation Law N0 18/2007 of 19/04/2007,

filing a case in courts of law does not stop expropriation process to be effected. Article 26 provides complaints procedures for individuals dissatisfied with the value of their compensation according to the law. It stipulates that dissatisfied persons have a period of 30 days after project approval decision has been taken to appeal (Article 19).

To ensure that the affected parties are fully aware and to reduce possible backlog of complaints, it should be noted in advance that most members of the rural communities take time to decide to complain within 30 day period required to file their complaints. As per international standards, grievances logged outside this timeframe may still be valid and legitimate. Customarily, the government expropriation authorities ensure that all affected people are fully informed, and will issue warnings about the consequences of failure to lodge their complaints in time. Within this customary procedure, affected people will be informed of the procedures before their assets are taken.

EARP will follow up the aggrieved PAP at each level to ensure that the grievances are resolved. Each sector should identify one PAP to work with EARP and the local leaders to ensure that the grievances are attended to in time. This is in addition to the existing Compensation Committee.

9. DESCRIPTION OF ORGANISATIONAL RESPONSIBILITIES

The table below gives the summary of responsibility and roles that should be played by every institution during the preparation of ARAP.

Roles and Responsibilities for each institution

ORGANIZATION	ROLES AND RESPONSIBILITY	
EARP team	• Screening of sub-projects to identify and compensation requirements;	
	• Work with District of Ruhango and Rulindo districts to create Compensation Committees;	
	• Provision of short term capacity building and technical support relating to and compensation activities to the members of compensation committees;	
PAPs	• Participation in documentation and valuation/measurement of assets of PAPs	
District authorities	• Review and sign off of all documentation (e.g. completed ARAPs, grievance forms, consultation plans).	
	• Participation in documentation of assets	
	Compensation of ARAP	
	• Responsible in monitoring and implementation	
Compensation	Development and implementation of ARAP, valuation of assets,	
Committee.	distribution of compensation payments, identification of land for replacement and effective consultation at the sector level, cell level, and at village level (Umudugudu)	
	• Representation of PAPs	
	• Facilitate coordination of information collation activities (such as surveys, supervising documentation) for monitoring purposes, in accordance with procedures put in place by the District authorities.	
	• Elect a representative of the Committee to act as Project Liaison Officer who has regular contact with PAPs and can lead consultation, public participation and grievance mechanisms.	
	• Responsible for ensuring that grievance mechanisms meet the requirements of the RPF legislation.	

9.1 Roles of EARP during crop fields Measurements

EARP played an oversight role in monitoring and ensuring that the process of surveying the cultivated land was done in an open and transparent manner and in the presence of all the PAPs. EARP informed the PAPs in advance and within adequate time on the dates when the survey and measurements/valuation would be done and insist upon the presence of the PAPs and local leaders especially village representatives in all meetings and documentation of assets.

9.2 Roles of the PAPs during crops and trees fields Measurements

The primary role of the PAPs during the process of measuring cultivated land situated in the right of way to be physically present and ascertain that indeed the measurements are correct and to their satisfaction. Upon being adequately satisfied with the measurements, their signatures were given as proof of approval.

9.3 Roles of Rulindo and Ruhango Districts during Assets Measurements

The authorities of Ruhango and Rulindo Districts will play an important role during survey and valuation of land targeted for the construction of MV lines.

- 1. Ensure that all the money sent to the districts for ARAP implementation is given to the affected people on time.
- 2. Working with EARP to ensure the satisfactory implementation of ARAP activities.
- 3. Ensure that all the complaints concerning the ARAP are addressed.

9.4 Additional Roles of EARP

- 1. Ensure that the ARAP process is implemented successfully.
- 2. Transferring money to the District for payment of compensation;
- 3. Working together with the District to ensure that complaints are dealt with and that the ARAP is implemented;

10. IMPLEMENTATION SCHEDULE

There will be steps to be followed during the implementation ARAP as shown in the table below

Implementation schedule

Item	Main activities	Responsible	Timing
		institution	
Public	Consultation meeting with	-Rulindo and	September-
consultation	the PAPs to inform them on	Ruhango Districts	October/2011
	scheduled activities and their	-EARP/EWSA	
	roles to accomplish the		
	ARAP and Compensation		
Database	Documentation of assets	-Ruhango and	October/ 2011
	(crops)	Rulindo Districts	
		-EARP/EWSA	
Disclosure of	To display to the PAPs the	-Ruhango and	July/2012
entitlement	results of the census.	Rulindo Districts	
		- EARP/EWSA	
Compensation	Compensation for crops and	- EARP/ EWSA	Ongoing October
of trees and	trees		2012
crops			
Monitoring	Follow up of the	-Ruhango and	December 2012
and	implementation	Rulindo Districts	
supervision		-EARP /EWSA	

11. FRAMEWORK FOR MONITORING, EVALUATION AND REPORTING.

Monitoring of the ARAP will be carried out during the whole process of affected assets valuation and compensation to ensure that the objectives are met and successful implementation of the ARAP occurs.

The monitoring will be carried out by a committee composed of Rulindo and Ruhango Districts representatives, representative at the Sector and Cell level and EARP, to ensure that all of the responsible implementing agencies follow the schedule and comply with the principles of the ARAP.

The table below illustrates the compensation implementation plan and responsible institutions that are expected to oversee the implementation;

Item	Main activities	Responsible	Commencement
		institutions	of monitoring
Public consultation	Consultation meeting with	-Ruhango and	November 2012
	the PAPs to inform them	Rulindo Districts	
	about scheduled activities	-EARP	
	and their roles to		
	accomplish the ARAP		
Database	Documentation of assets	Ruhango and	November 2012
	(crops) and land	Rulindo Districts	
	measurement	-EARP	
Disclosure of	To display to the PAPs the	-EARP	December 2012
entitlement	results of the census.		
Compensation	Compensation for crops	Ruhango and	December 2012
		Rulindo Districts	
	Exchange of land	Ruhango and	December 2012
		Rulindo Districts	

Estimated costs for Monitoring, evaluating and reporting

12.1 Compensation Implementation Completion report

A completion report of the entire compensation process for this project will be prepared and will include a hand over certificate which will provide a verification of when the compensation and

assistance were undertaken and to whom these services were provided as well as to indicate that indeed all the compensation has been delivered.

This report will be prepared and submitted to the World Bank within 3 months of completion of compensation payments or before the Implementation Completion Report by the World Bank for EARP Sub- projects. The ARAP implementation report should include (but not be limited to) the following information:

- List of people affected
- List of people and total budget compensated during implementation
- Maps of the sub project areas indicating the segments /sections concerned
- Grievance redress mechanism if applicable

13: Rates of Valuation of Crops

Type of Crop	Unity	Age	Value (rwf)
Inanasi	Cluster		300
Ananas			
Pineapple			
Ibinyomoro	Plant	0 to 1 year	1300
Prunier du japon		1 to 3 years	2550
Tree Tomato		3 to 5 years	2000
Umwembe	Plant	0 to 1 year	3450
Manguier		1 to 3 years	7000
Mango		3 to 5 years	9000
Ipera	Plant	0 to 2 years	3450
Goyavier		2 to 4 years	7000
Guava		\geq 4 years	9000
Ірарауі	Plant	0 to 1 year	1200
Papaye		1 to 3 years	9000
Papaya		\geq 3 years	10,700
Avocat	Plant	0 to 1 year	4005
Avocatier		1 to 3 years	13,020
Avocado		\geq 3 years	24,060
Moringa	Plant	0 to 1 year	1000
Moringa		1 to 3 years	4005
Moringa trees		3 to 5 years	5500
		\geq 5 years	7500

ABBREVIATED RESETTLEMENT ACTION PLAN FOR CONSTRUCTION OF MV LINES IN RULINDO AND RUHANGO DISTRICTS PAGE 18

Ibindi biti	Plant	0 to 2 years	2100
Other fruit trees (not listed in the		2 to 4 years	4500
crop valuation document)		4 to 5 years	5500
Ibiti bitanga imiti (umuravumba,	Plant		2800
igicunshu, umwenya,)	1 mill		2000
Medicinal crops			
Urutoke	Mat	0 to 1 year	500
Bananes		\geq 1 year	2500
Bananas	Are	0 to 1 year	22,00
	Are	\geq 1 year	110,000
Urusenda	Plant	0 to 6 months	150
Pilipili	Plant	≥ 1 year	650
	Are	0 to 6 months	15,000
	Are	≥ 1 year	65,000
Urubingo Penissetum	Are		10,000
Elephant Grass			
Imiyenzi	Cluster	Young Age	105
Euphorbes		Average	525
Spurges		Aged	920
Imiyenzi nu rugo	m	Young Age	270
Enclos d'euphorbes		Average	420
Spurge enclosure		Aged	920
Imihate	Cluster	Young Aged	125
Dracaenas		Average Age	575
Imihate y'urugo	m	Young Age	285
Enclos de Dracaenas	DI	Average Age	860
Umuvumu	Plant	Young Age	270
Ficus		Average	860
Ficus	DI	Aged	2860 to 4290
Imiko	Plant	Young Age	270
11 * . 1* 1 */*	Dlaut	Average Age	450
Ibindi biti Other trees not encoified	Plant	Young Age	105
Other trees not specified		Average	270
n-:hanahana	Plant	Aged	450 105
Ikibonobono Ricin	Plant	Young Age	575
Castor Oil Plant		Average	715
Sipure – Cypres	Diant are	Aged Young	286/plant, 7150/are
Gereveliya – Greveleia	Plant, are		1 /
Gerevenya – Greveneia Gasiya – Acacia		3 to 5 years	572 to 858/plant,
Pinusi – Pinus			13,585/are
Umusave – Markhamia		5 to 10 years	1287 to 2145/plant,
Sederela – Terminalia			22,880/are
		≥ 10 years	4290 to 5720/plant,

ABBREVIATED RESETTLEMENT ACTION PLAN FOR CONSTRUCTION OF MV LINES IN RULINDO AND RUHANGO DISTRICTS PAGE 19

		57,200/are
Pasiparumu	m ²	620
Pasparum		
Ibishyimbo	Are	2250
Haricots		
Beans		
Amasaka	Are	3500
Sorgho		
Sorghum		
Amateke	Plant, are	80/plant, 20,000/are
Colocases		
Imyumbati	Plant, are	90/plant, 4050/are
Manioc		
Cassava		
Umuceri	Are	14,000
Riz		
Rice		